# Brighton And Hove High School, Montpelier Road BH2022/01505

91



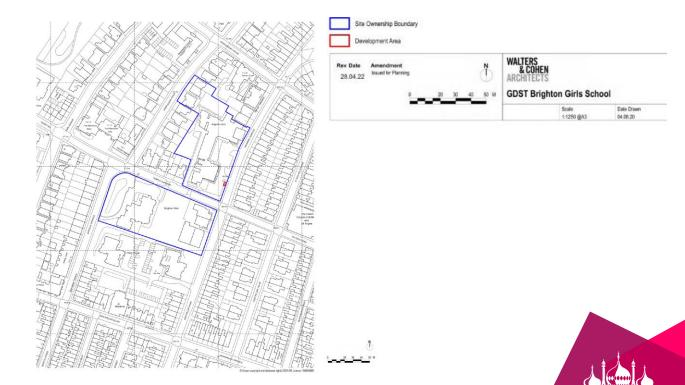
### **Application Description**

8

Installation of commemorative blue plaque to east boundary wall to replace existing commemorative stone plaque.



#### **Location Plan**



Brighton & Hove City Council

#### **Aerial photo(s) of site**





#### **3D Aerial photo of site**






#### Street photo(s) of site





#### **Dimensions: Existing Stone**






#### **Dimensions: Existing Stone**






#### **Dimensions: Proposed blue plaque**





#### **Proposed blue plaque**





## **Key Considerations in the Application**

- The preservation of the listed building, its setting and its architectural features.
- The preservation of the charater and appearance of the Montpelier and Clifton Hill Conservation Area.



## **Conclusion and Planning Balance**

- The plaque would provide public benefits by way of its increased visibility and by clearly indicating the position of a heritage asset.
- These public benefits outweigh the less than substantial harm cause by the addition of the plaque.

102

